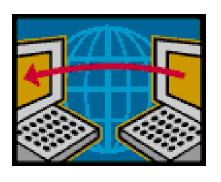


Redistricting in Louisiana Past & Present Regional Educational Presentation New Orleans January 28, 2010



To get more information regarding the Louisiana House of Representatives redistricting process go to:

http://house.louisiana.gov/H_Redistricting2011



Fan "Louisiana House of Representatives Redistricting" on Facebook

This PowerPoint presentation is available now at:

http://house.louisiana.gov/H_Redistricting2011/default_RedistMeetings2011.htm

1/28/2010

2010 Census Presentation

U. S. Census Bureau
Gabriel Sanchez
Lacey Loftin
Phyllis Boudreaux

What is Redistricting?

Reapportionment means



Redistricting means



Districts

- House & Senate districts
- Congressional districts
- P.S.C. districts
- B.E.S.E. districts
- Supreme Court districts
- Election districts of lower courts



Legislature's Responsibility

- Redistricting is undertaken every 10 years following the federal decennial census
- New redistricting plans are based on the latest decennial population counts



Why?

- Apportionment of Congress
- Article III, Section 6 of the Constitution of La.
- 14th Amendment of the U.S. Constitution



- U. S. Constitution
- Voting Rights Act of 1965
- Louisiana Constitution
- Louisiana Statutes



U. S. Constitution



One Person, One Vote



Population Equality -- One Person, One Vote

- Congress
 - Article I, Section 2 and 14th Amendment
 - Representatives ... apportion among the ... states ... according to their respective numbers
 - Districts must be as nearly equal in population as practicable
 - Deviation and overall range: close to zero as "practicable"

1/28/2010

Population Equality -- One Person, One Vote

State Legislative Jurisdictions

- 14TH Amendment--Equal Protection Clause
 - Districts substantially equal in population
 - A maximum overall deviation range of ± 5%

1/28/2010

Louisiana Constitution

- LOUISIANA LEGISLATURE
 - Article III, Section 1: Single Member Districts
 - Article III, Section 3: no more than 39 Senators; 105
 Representatives
 - Article III, Section 6:
 - Legislature must be redistricted by Dec. 31, 2011 or any elector can petition the Supreme Court to do it
 - Must use Census Population Data



Proposed Timeline For Redistricting

- April 1, 2010: Census Day
- December 2010: President of the U.S. notified of the population of each state
- January 2011: State Informed About Number of Congressional Seats allocated to Louisiana
- February ___, 2011: Census Data is delivered to the Legislature
- February ___, 2011: Committee hearing on Census data
- February __-March __, 2011: Public Hearings around the state


Timeline For Redistricting (Cont.)

- April __ __, 2011: Proposed Extraordinary Session to establish new Legislative, Congressional, Supreme Court, Public Service Commission, and BESE districts
- April 25 June 23, 2011: Regular Session
- End of April-May 2, 2011: Proposed deadline for Submission of Plans for preclearance
- August 29, 2011: Deadline for SOS to receive notice of preclearance of Legislative plans (R.S. 18:1942)
- September 6 8, 2011: Qualifying dates for Legislative & BESE elections
- October 22, 2011: Primary Election for members of the legislature and elected BESE members
- November 19, 2011: General Election



Timeline For Redistricting (Cont.)

- December 31, 2011: Article III, §6 deadline for the Legislature to redistrict itself
- **January 9, 2012:** Inauguration Day
- June 27, 2012: Deadline for Secretary of State to receive notice of preclearance of plans for Congress, Public Service Commission, Supreme Court, and other judgeships for inclusion on fall ballot (R.S. 18:1942)
- July 5, 6, & 9, 2012: Qualifying for regular elections
- August 25, 2012: First Party Primary for Congress
- October 6, 2012: Open Primary Election for Supreme Court and Public Service Commission (staggered terms) and Second Party Primary for Congress
- November 6, 2012: General Election



The 2010 Census

- Primary Purpose: A count of persons in each state as of April 1, 2010, for the apportionment of Representatives in Congress
- Secondary Purpose: Redistricting
 - Public Law 94-171 requires the Census Bureau to report population data by various geographic areas
- Other Purposes: Making public policy decisions and fund allocation



Census Population is reported by Geographic Area

- Parishes
- Legislative districts
- Municipalities & Census Designated Places
 - Census Tracts
 - Voting Districts (Precincts)
 - Census Block Groups
 - Census Blocks





Building Blocks For Legislatively Drawn Plans

 The Legislature uses precincts as the building blocks for redistricting plans

 Parish Governing Authorities are required to use census block boundaries as the boundaries for precincts

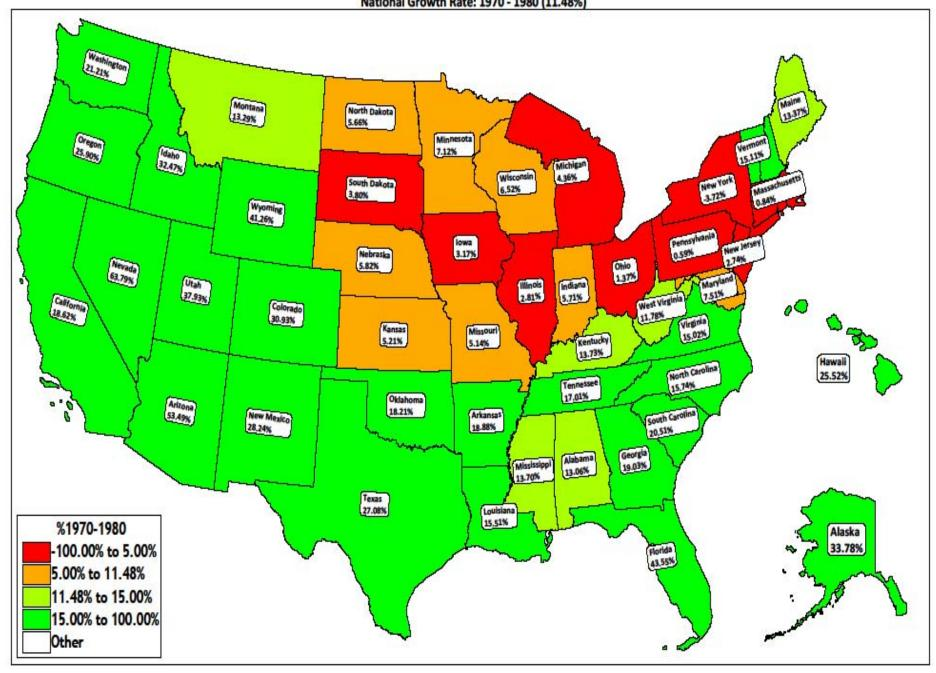
P.L. 94-171 Data Includes the Following Tabulations By Precinct

Total Population

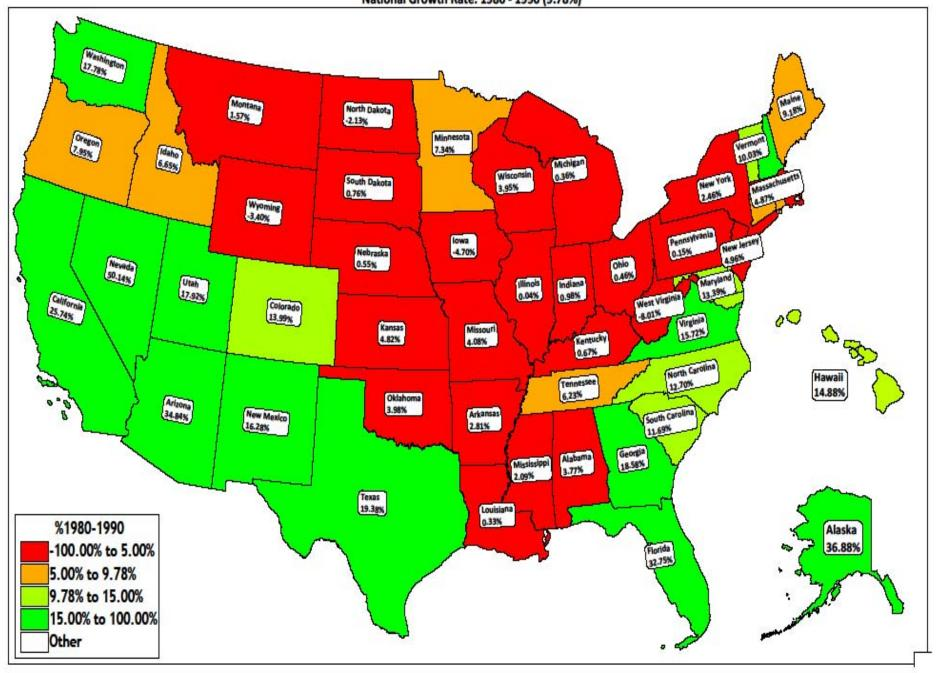
Voting Age Population (over 18)

Racial Data

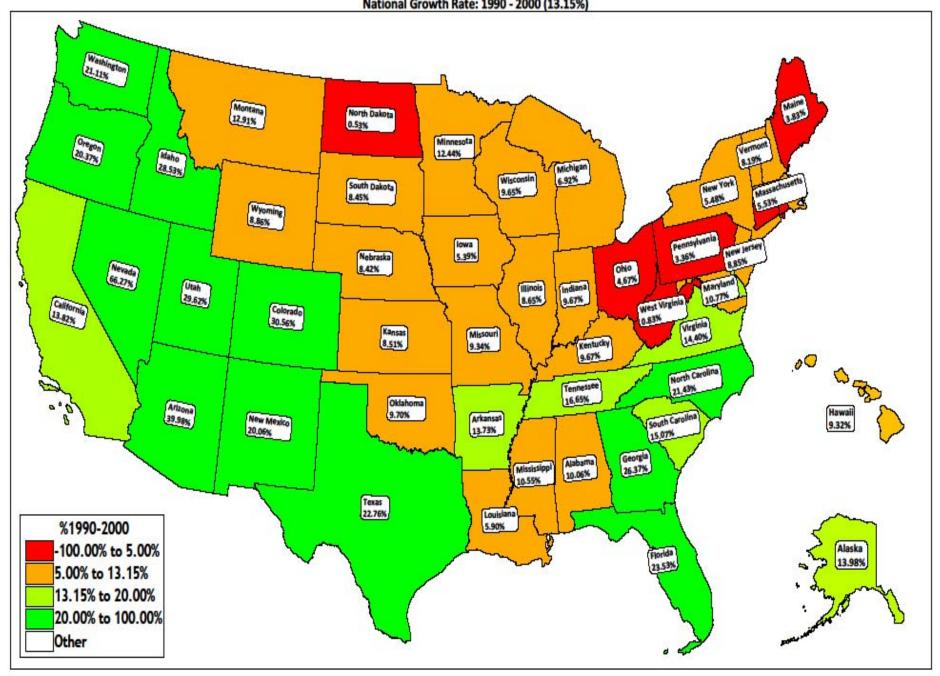
National Growth Rate: 1970 - 1980 (11.48%)



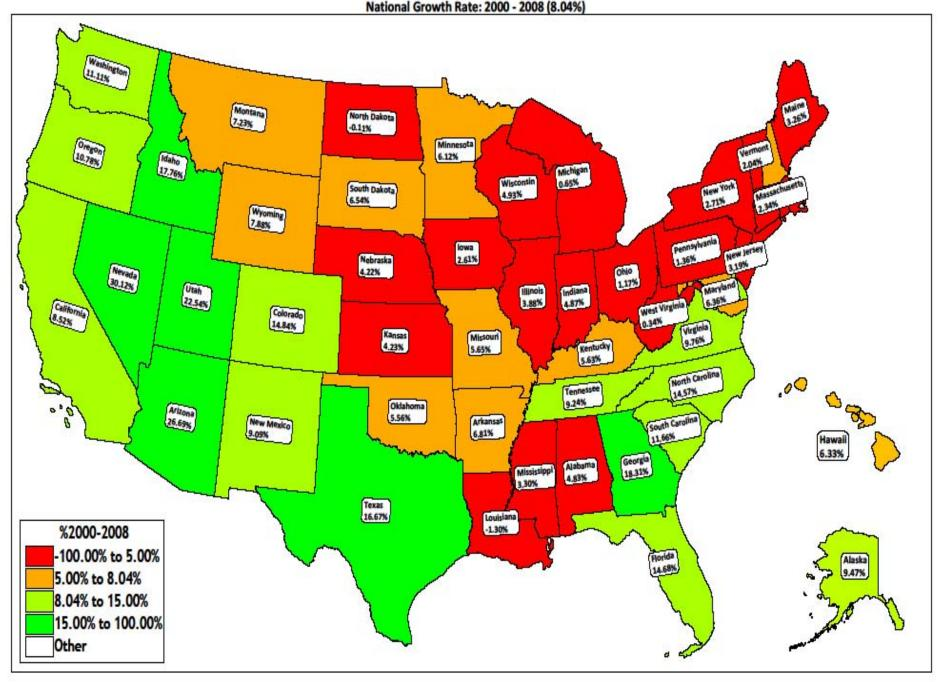
National Growth Rate: 1980 - 1990 (9.78%)



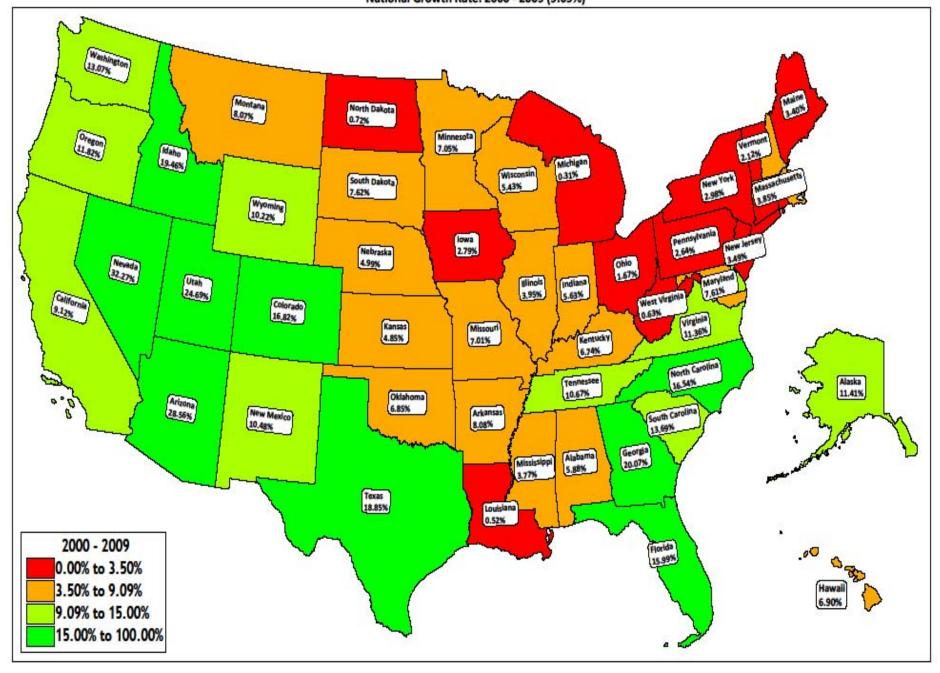
National Growth Rate: 1990 - 2000 (13.15%)



National Growth Rate: 2000 - 2008 (8.04%)



National Growth Rate: 2000 - 2009 (9.09%)



Congress

Ideal Population Thru the Decades*

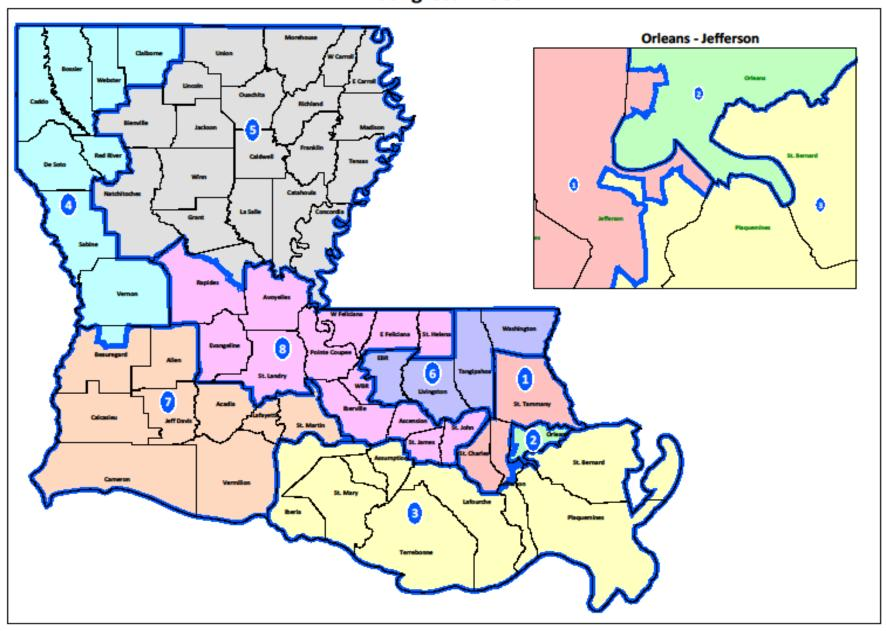
*The 2009 figure is based upon the 2009 Census Estimate and the 2010 figure is based

upon	the	Census	Projection	
apon	$\mathbf{u} \cdot \mathbf{v}$		1 1010011011	

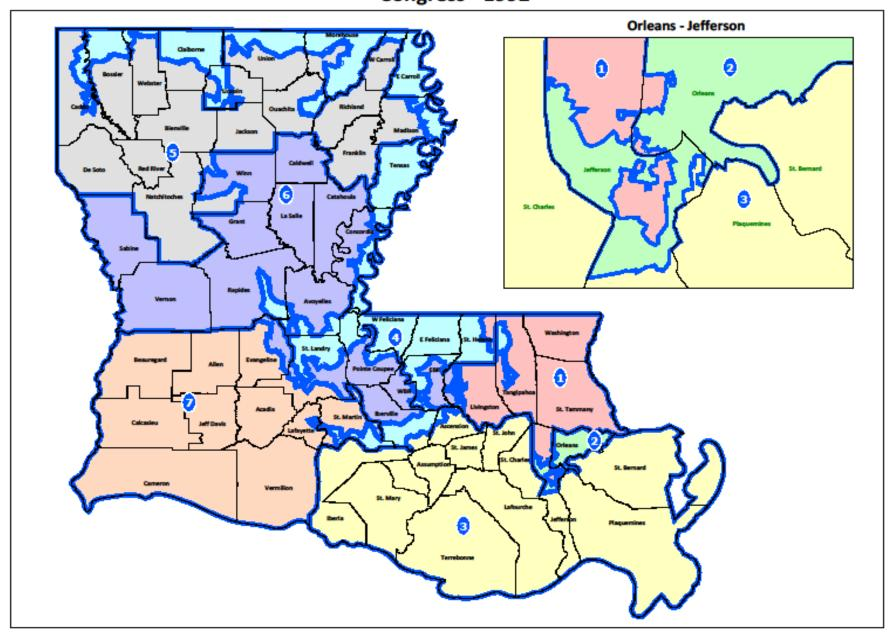
Decade	Districts	Ideal Population
1980	8	525,738
1990	7	602,853
2000	7	638,425
2009*	7	641,725
2009*	6	748,679
2010*	7	667,526
2010*	6	778,780

1/28/2010

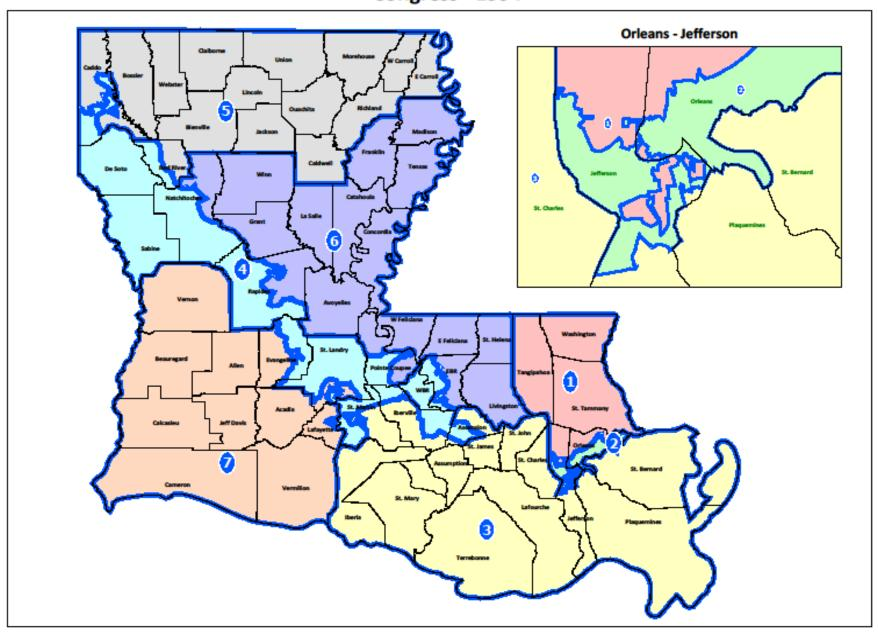
Congress - 1980



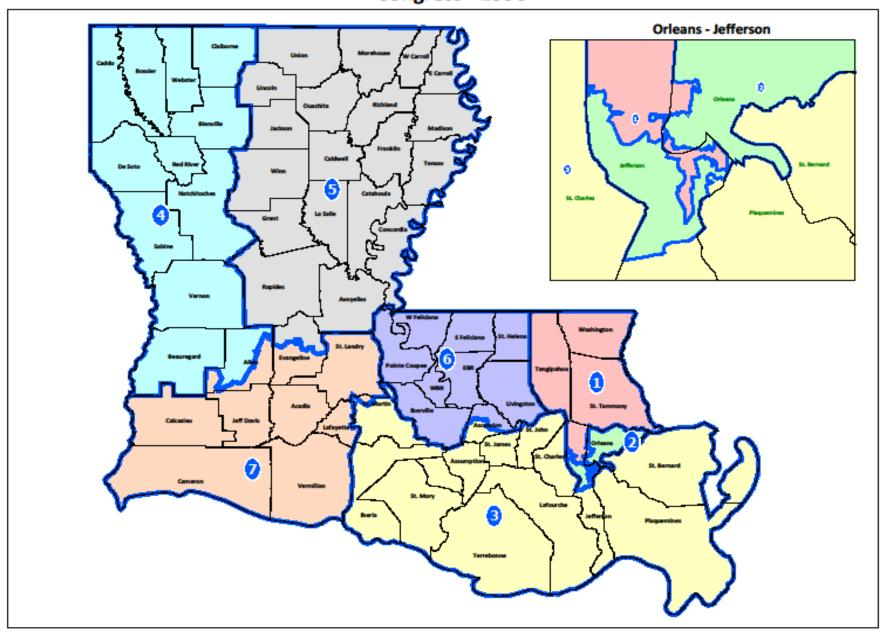
Congress - 1992



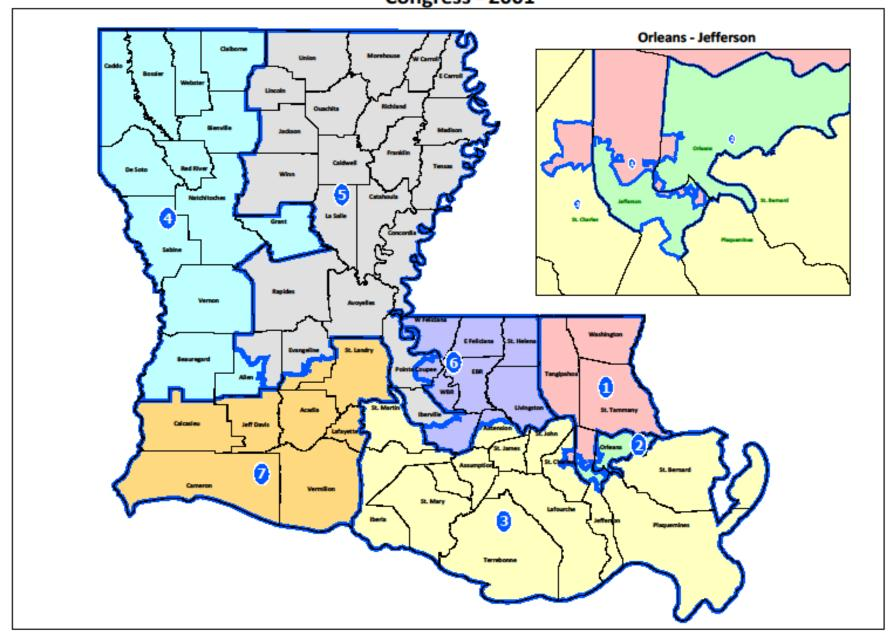
Congress - 1994



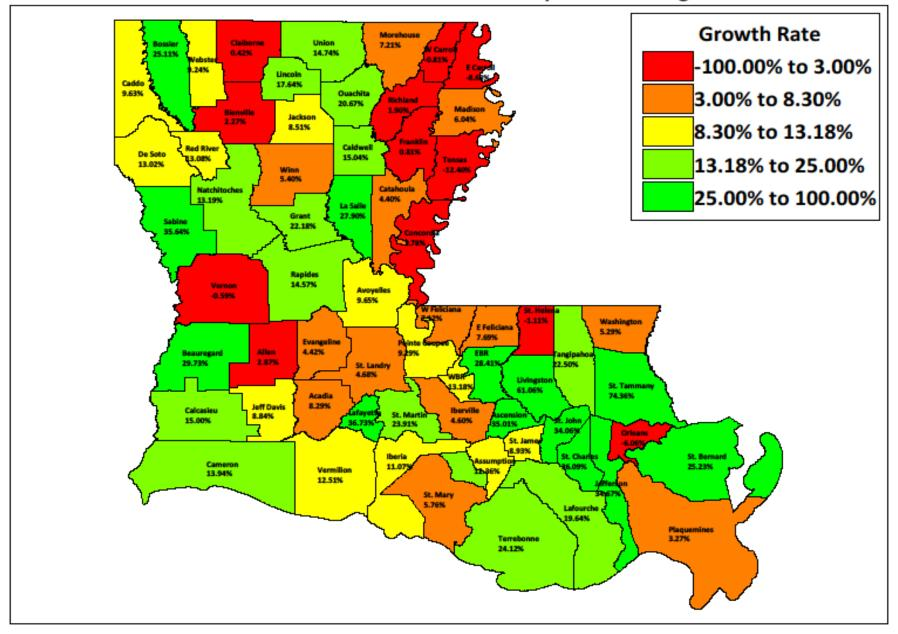
Congress - 1996



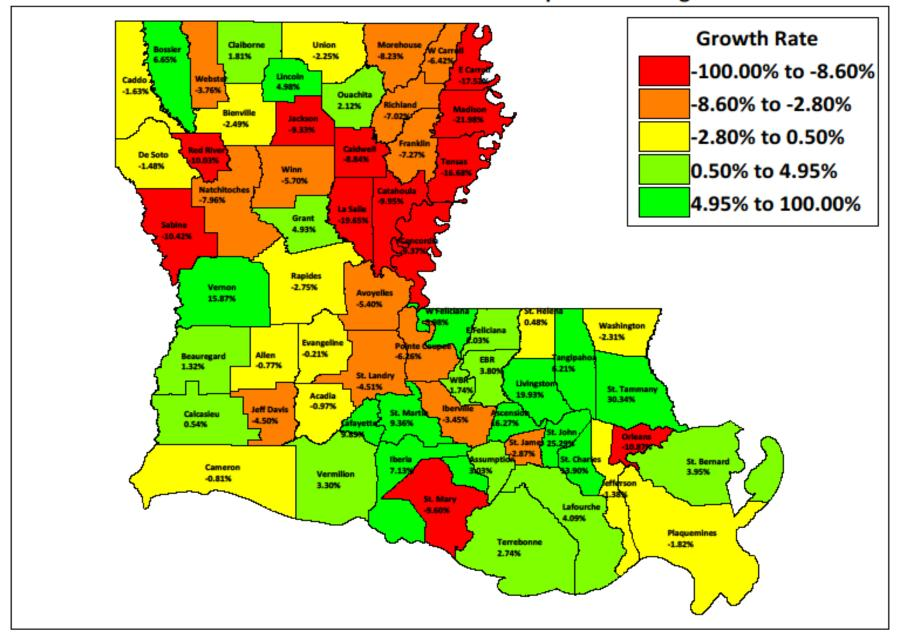
Congress - 2001



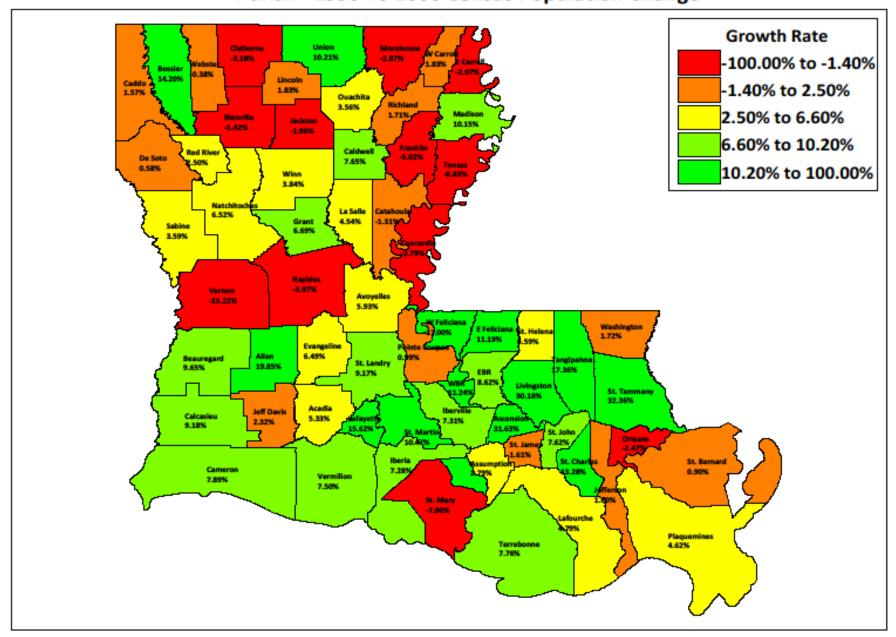
Parish - 1970 To 1980 Census Population Change



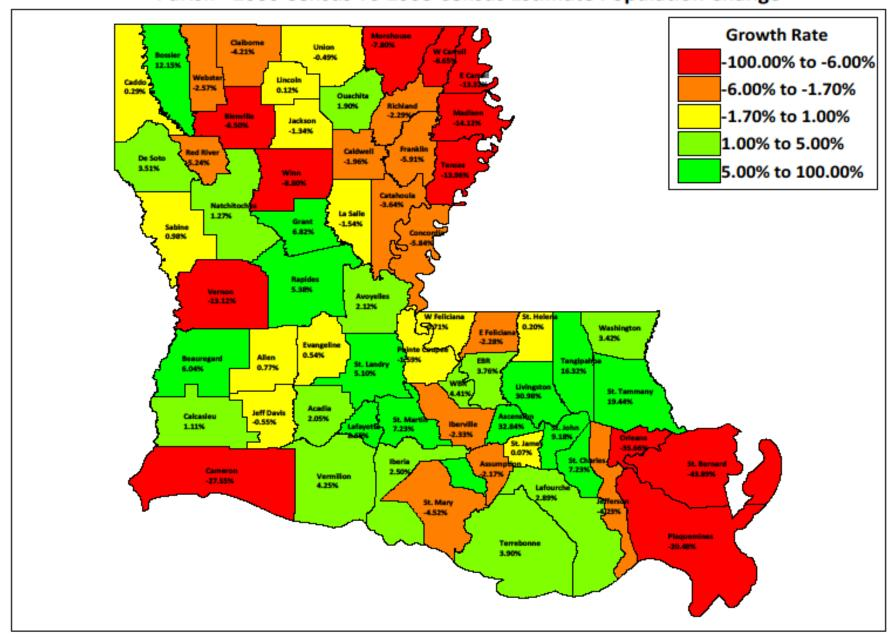
Parish - 1980 To 1990 Census Population Change



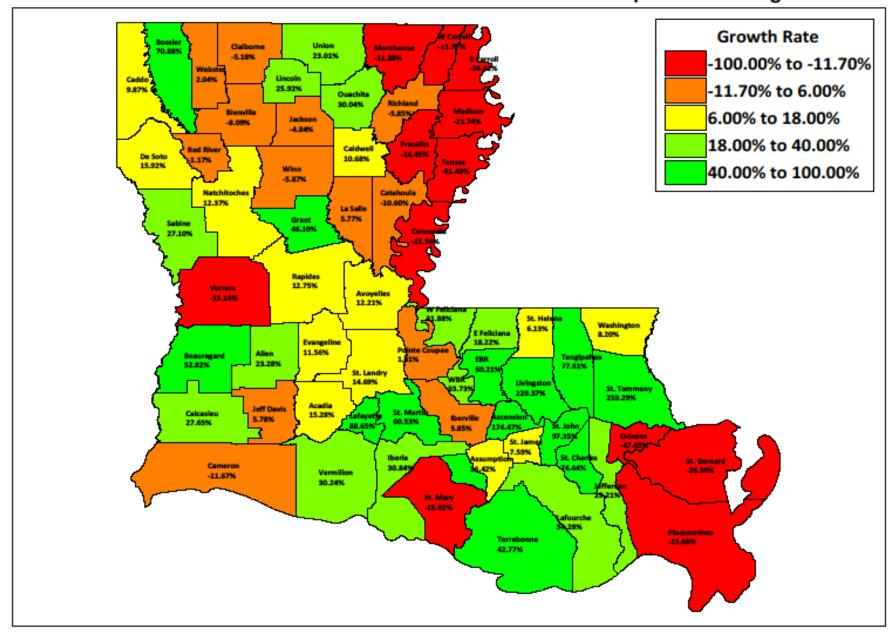
Parish - 1990 To 2000 Census Population Change



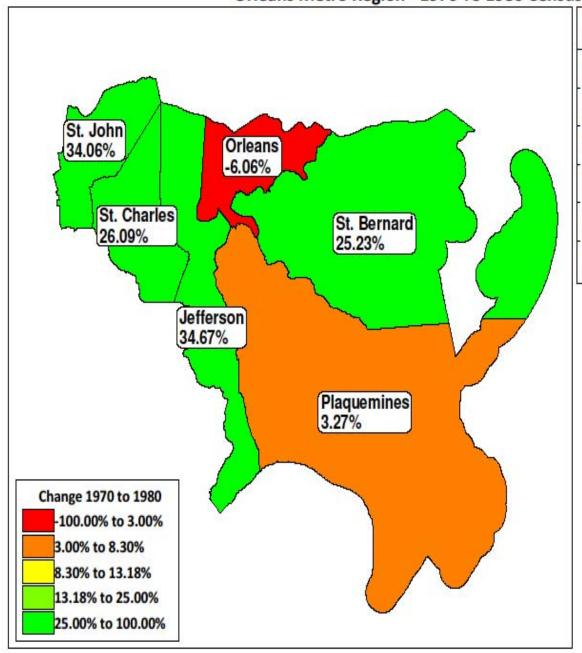
Parish - 2000 Census To 2008 Census Estimate Population Change



Parish - 1970 Census To 2008 Census Estimate Population Change

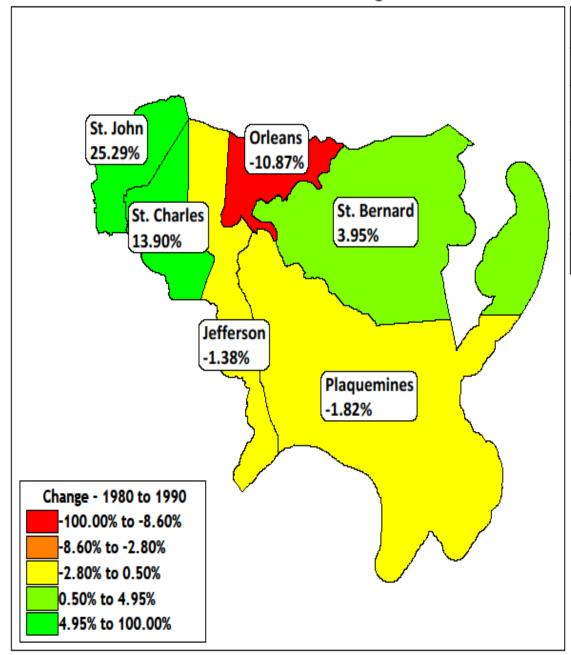


Orleans Metro Region - 1970 To 1980 Census Population Change



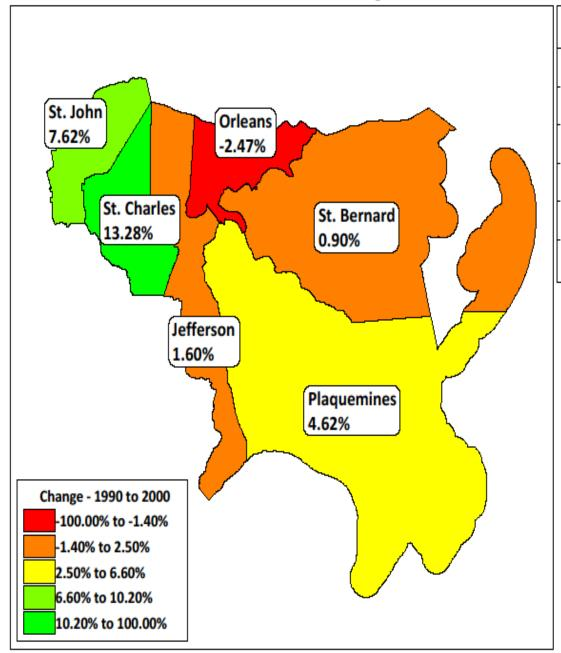
Parish	Population	Change
Orleans	557,515	-35,956
Plaquemines	26,049	824
St. Charles	37,259	7,709
St. John	31,924	8,111
St. Bernard	64,097	12,912
Jefferson	454,592	117,024

Orleans Metro Region - 1980 To 1990 Census Population Change



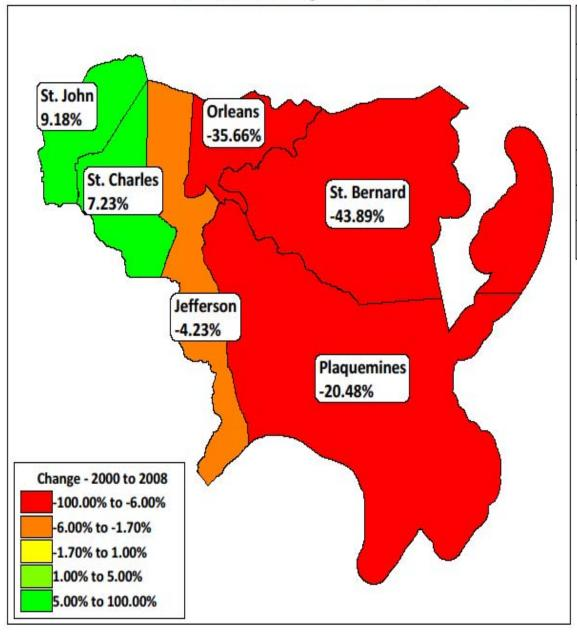
Parish	Population	Change
Orleans	496,938	-60,577
Jefferson	448,306	-6,286
Plaquemines	25,575	-474
St. Bernard	66,631	2,534
St. Charles	42,437	5,178
St. John	39,996	8,072

Orleans Metro Region - 1990 To 2000 Census Population Change



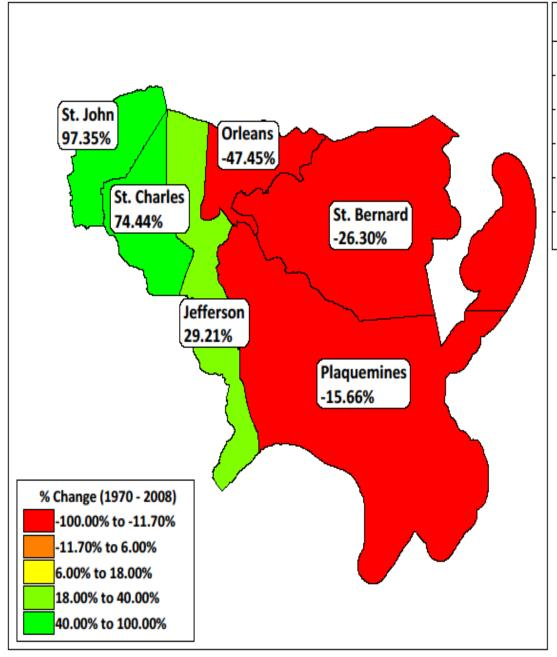
Parish	Population	Change
Orleans	484,674	-12,264
St. Bernard	67,229	598
Plaquemines	26,757	1,182
St. John	43,044	3,048
St. Charles	48,072	5,635
Jefferson	455,466	7,160

Orleans Metro Region - 2000 Census To 2008 Census Estimate Population Change



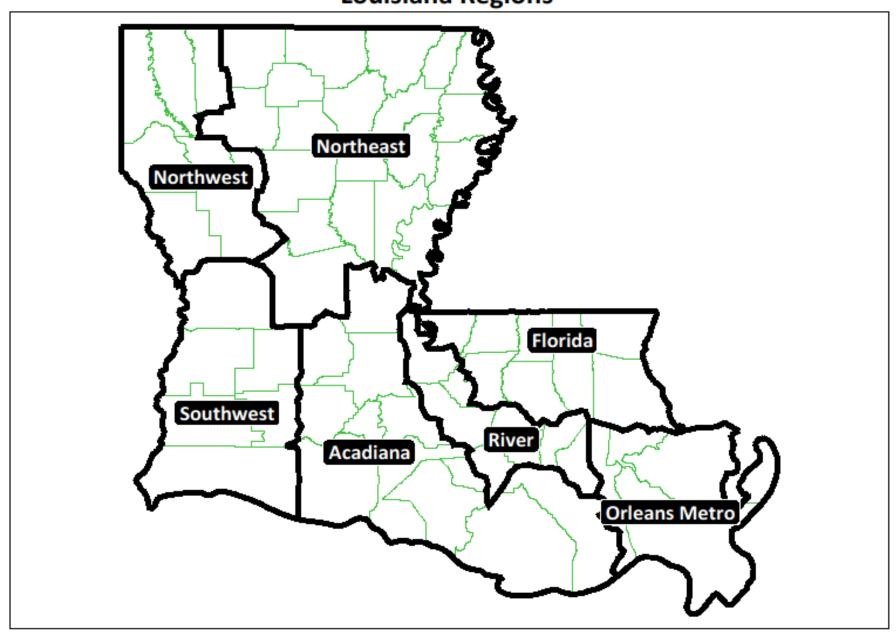
Parish	Estimate	Change
Orleans	311,853	-172,821
St. Bernard	37,722	-29,507
Jefferson	436,181	-19,285
Plaquemines	21,276	-5,481
St. Charles	51,547	3,475
St. John	46,994	3,950

Orleans Metro Region - 1970 Census To 2008 Census Estimate Population Change



Parish	Change	% Change
Orleans	-281,618	-47.45%
St. Bernard	-13,463	-26.30%
Plaquemines	-3,949	-15.66%
Jefferson	98,613	29.21%
St. Charles	21,997	74.44%
St. John	23,181	97.35%

Louisiana Regions



House District Ideal Population Thru the Decades*

*The 2009 figure is based upon the 2009 Census Estimate and the 2010 figure is based upon the Census Projection



• 1970 Ideal: 34,697

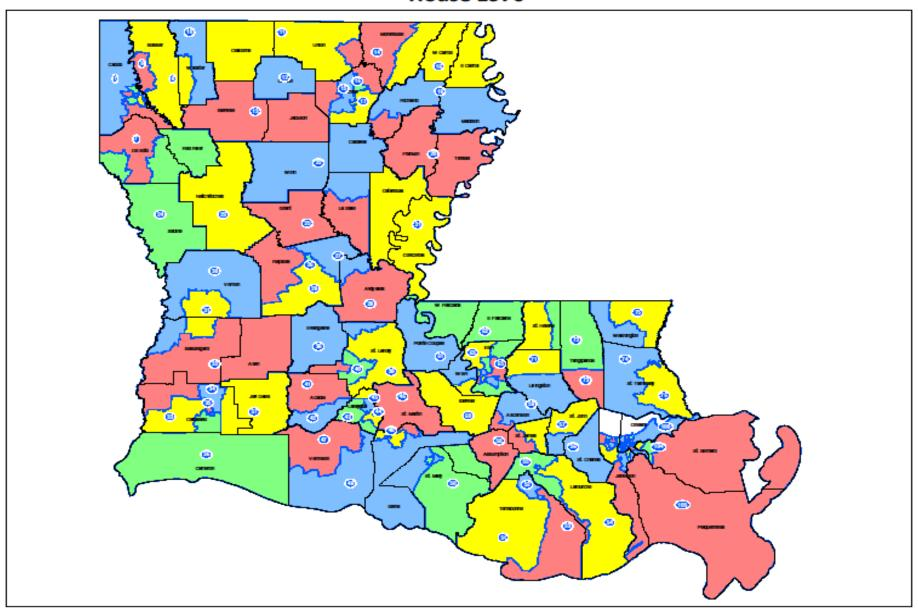
• 1980 Ideal: 40,037

• 1990 Ideal: 40,190

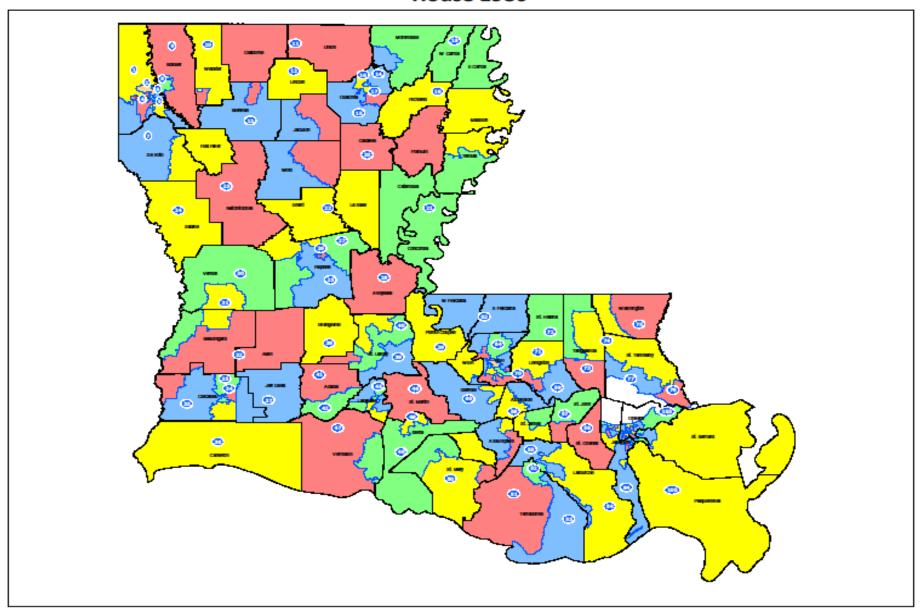
• 2000 Ideal: 42,561

• 2009 Ideal: 42,781*

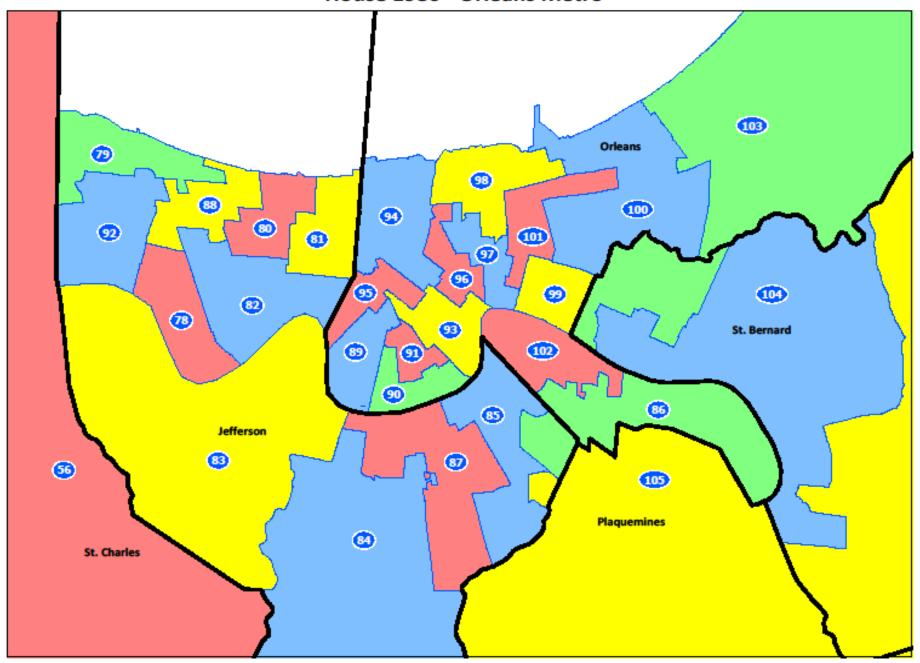
• 2010 Ideal: 43,930*

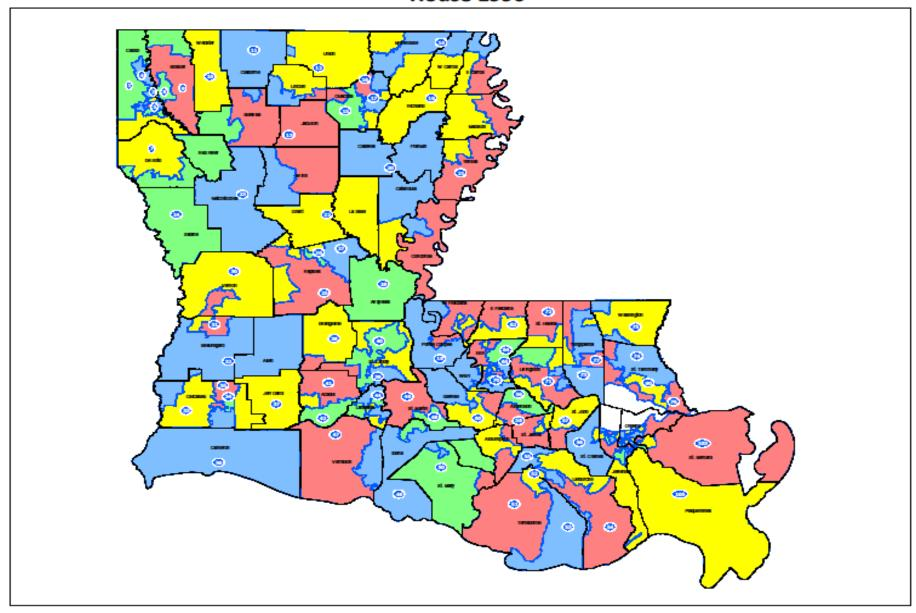


House 1970 - Orleans Metro **@ @** Orleans **® ®** 3 **@ @** St. Bernard 5 **⊕** Jefferson St. Charles **Plaquemines**

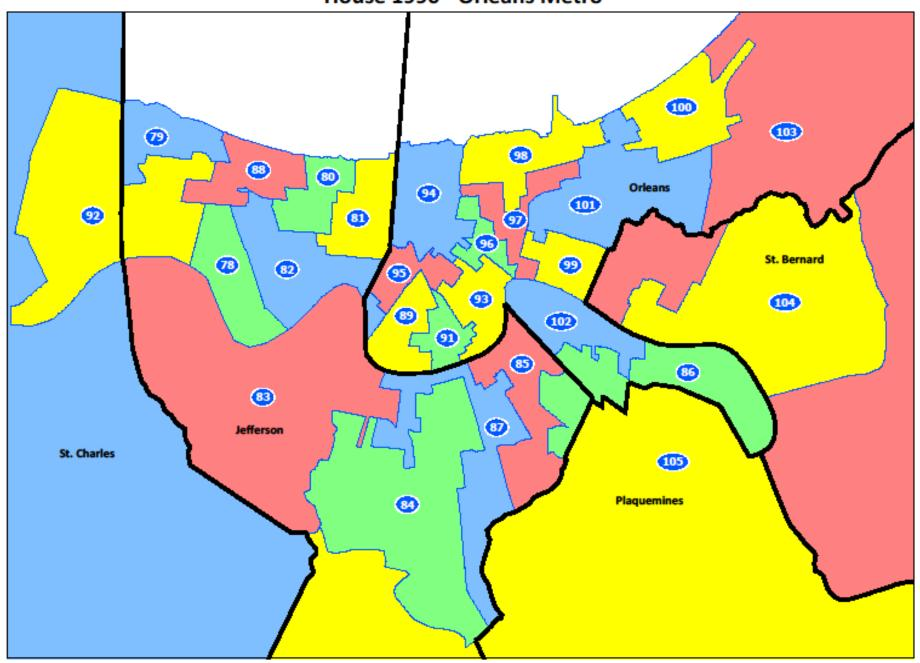


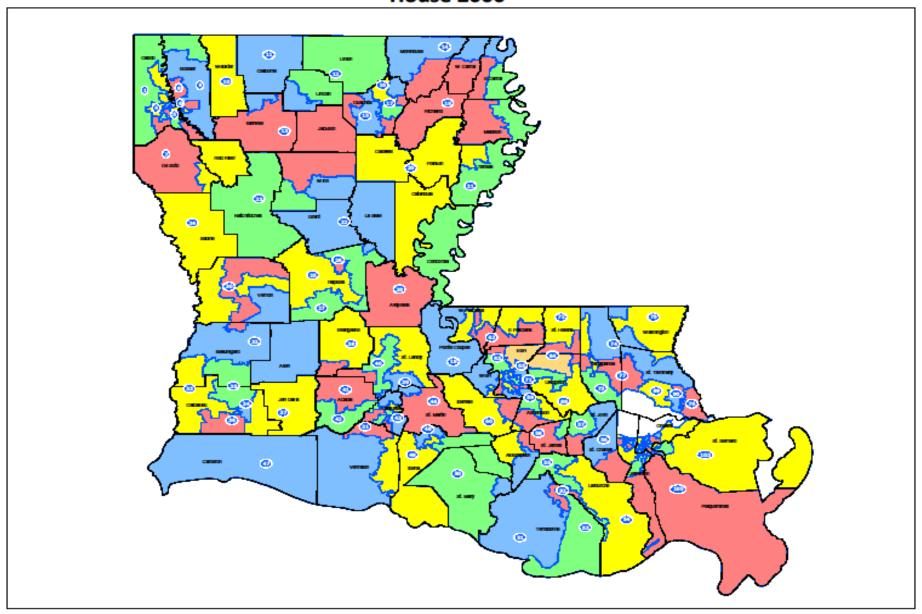
House 1980 - Orleans Metro



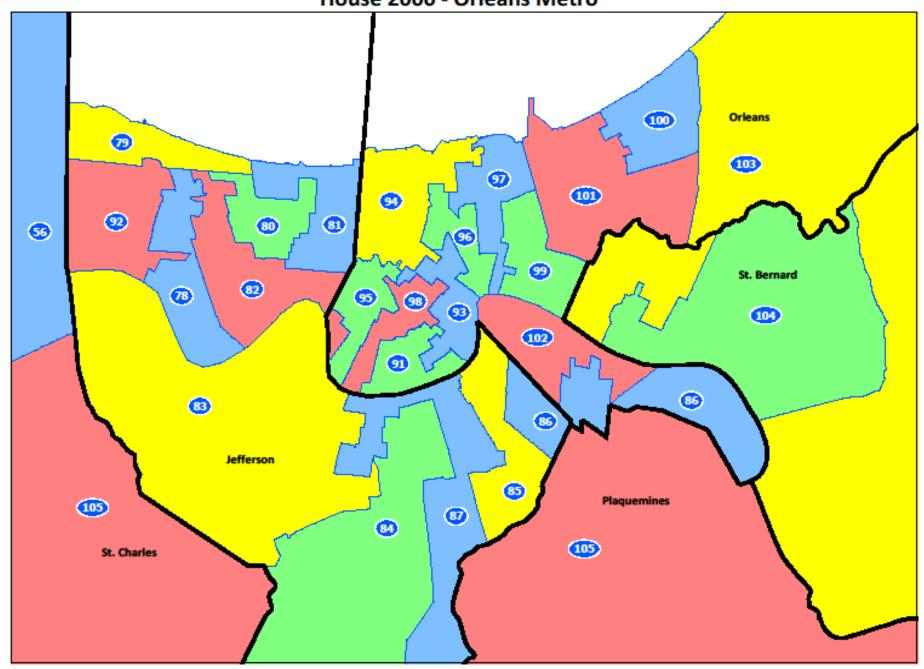


House 1990 - Orleans Metro





House 2000 - Orleans Metro



BESE Ideal District Population

*The 2009 figure is based upon the 2009 Census Estimate and the 2010 figure is based upon the Census Projection

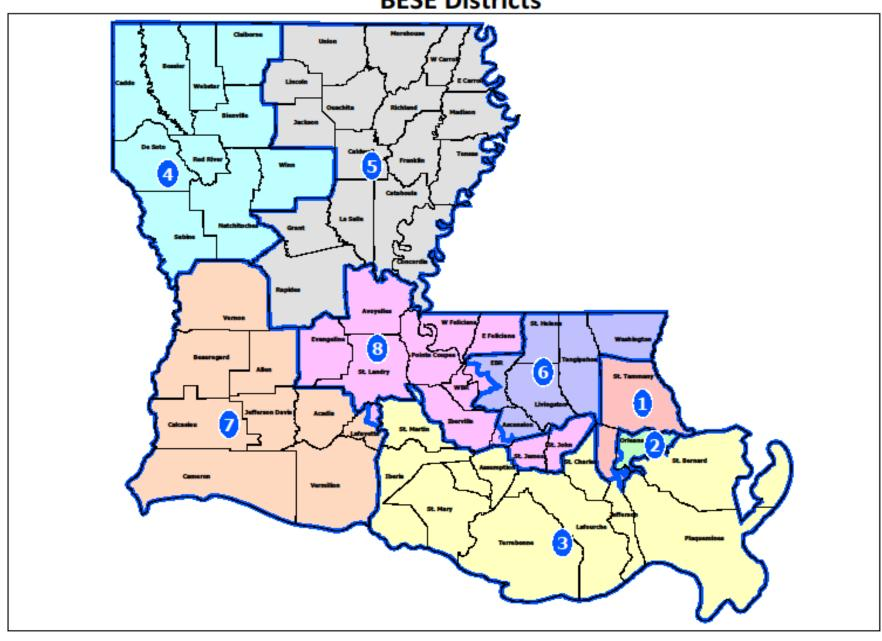
• 1990 Ideal: 527,496

• 2000 Ideal: 558,622

2009 Ideal: 561,509*

2010 Ideal: 576,584*

BESE Districts



Supreme Court Ideal District Population

*The 2009 figure is based upon the 2009 Census Estimate and the 2010 figure is based upon the Census Projection

1990 Ideal: 602,853

2000 Ideal: 638,425**

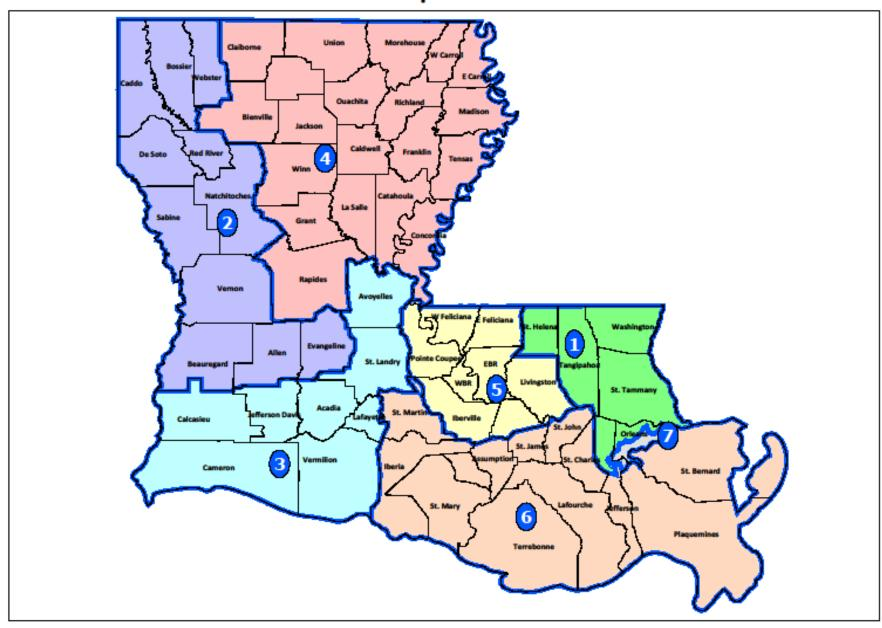
2009 Ideal: 641,725*

2010 Ideal: 658,954*

(**Note: Supreme Court Districts were not redrawn following the 2000 Census)

1/28/2010

LA Supreme Court





Public Service Commission Ideal District Population

*The 2009 figure is based upon the 2009 Census Estimate and the 2010 figure is based upon the Census Projection

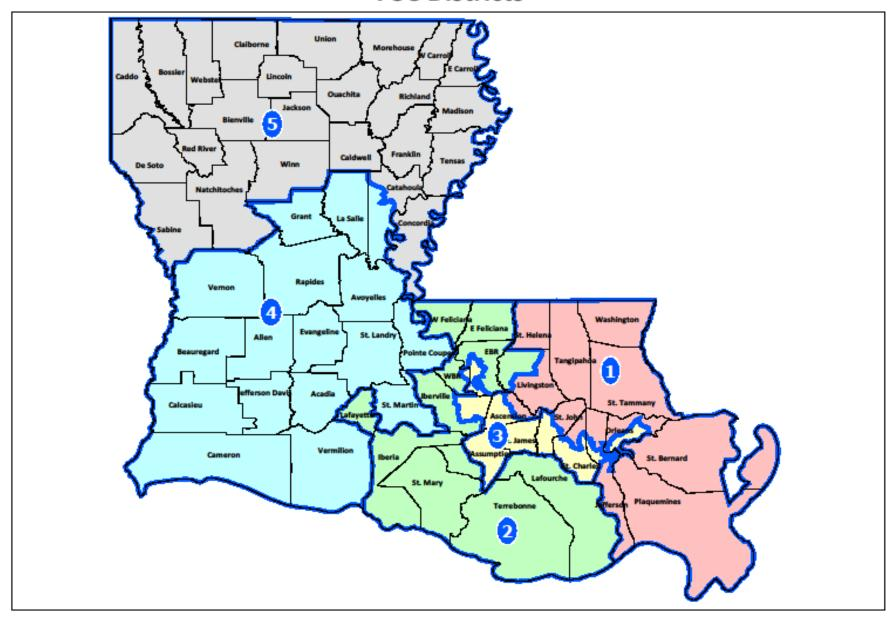
1990 Ideal: 843,994

2000 Ideal: 893,795

2009 Ideal: 898,415*

2010 Ideal: 922,535*

PSC Districts



Discrimination Against Minorities

Section 5 of the Voting Rights Act

In covered jurisdictions, plans must be precleared

- Louisiana IS a covered jurisdiction
- As are ALL of its subdivisions
- Do not allow Retrogression
- "Any discriminatory purpose"
- No discriminatory effect
- No requirement to maximize minority representation

Discrimination Against Minorities

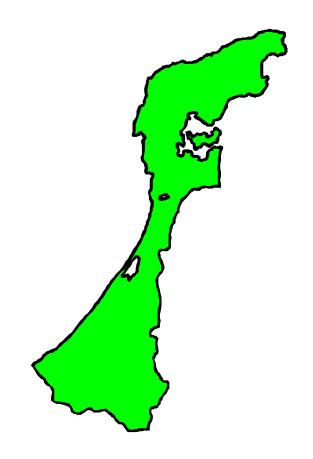
Section 2 of the Voting Rights Act

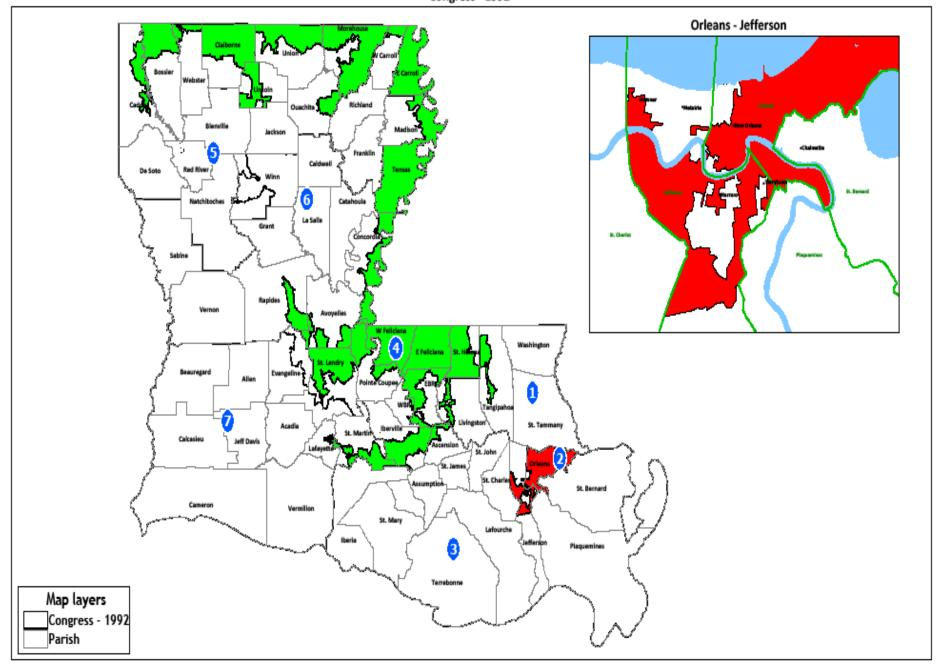
- National standard
- No discriminatory effect
- Gingles preconditions
- Totality of the circumstances
- Districts in which a minority has a fair chance to win



Racial Gerrymandering

- What is racial gerrymandering?
- Equal Protection
 Clause
- What was the rationale in drawing district lines?





Racial Gerrymandering (cont.)

 Race-conscious redistricting is not per se unconstitutional

- Consideration of race-neutral districting principles
 - Compactness, contiguity, communities of interest, respect for political subdivisions, protection of core districts

Racial Gerrymandering (cont.)

- If race is found to be the "predominant overriding factor," strict scrutiny will apply
- What must a state prove for the plan to survive strict scrutiny?
 - A law narrowly tailored to serve a compelling state interest

1/28/2010

WEB Addresses of Interest

- House Redistricting Home Page
 - http://house.louisiana.gov/H_Redistricting2011/
- Page for this Educational Presentation
 - http://house.louisiana.gov/H_Redistricting2011/default
 RedistMeetings2011.htm

Key Contacts

House & Governmental Affairs Committee 225-342-2403

- Shawn O'Brien Secretary225-342-2403
- Patricia Lowrey Dufour Legislative Analyst
 225-342-2396
- Mark Mahaffey Attorney225-342-2598
- Alfred Speer Clerk of the House 225-342-7259
- Dr. William Blair Demographer
 225-342-2591